



6235 KENNEDY RD, MISSISSAUGA, ON

Address

6235 KENNEDY RD, MISSISSAUGA, ON

Notes

This floor plan has been created from a Matterport MC250 Pro2 (accurate within +/- 2% within 15' from scan positions).

While every attempt has been made to ensure the accuracy of the floor plan, Sky Sight Aerial Solutions Inc. assumes no liability for any errors, omissions, or misstatements. This plan is for illustrative purposes and should only be used as such.

No.	Revision/Issue	Date

Project Name

6235 KENNEDY RD, MISSISSAUGA, ON

Project Type

GROUND FLOOR PLAN

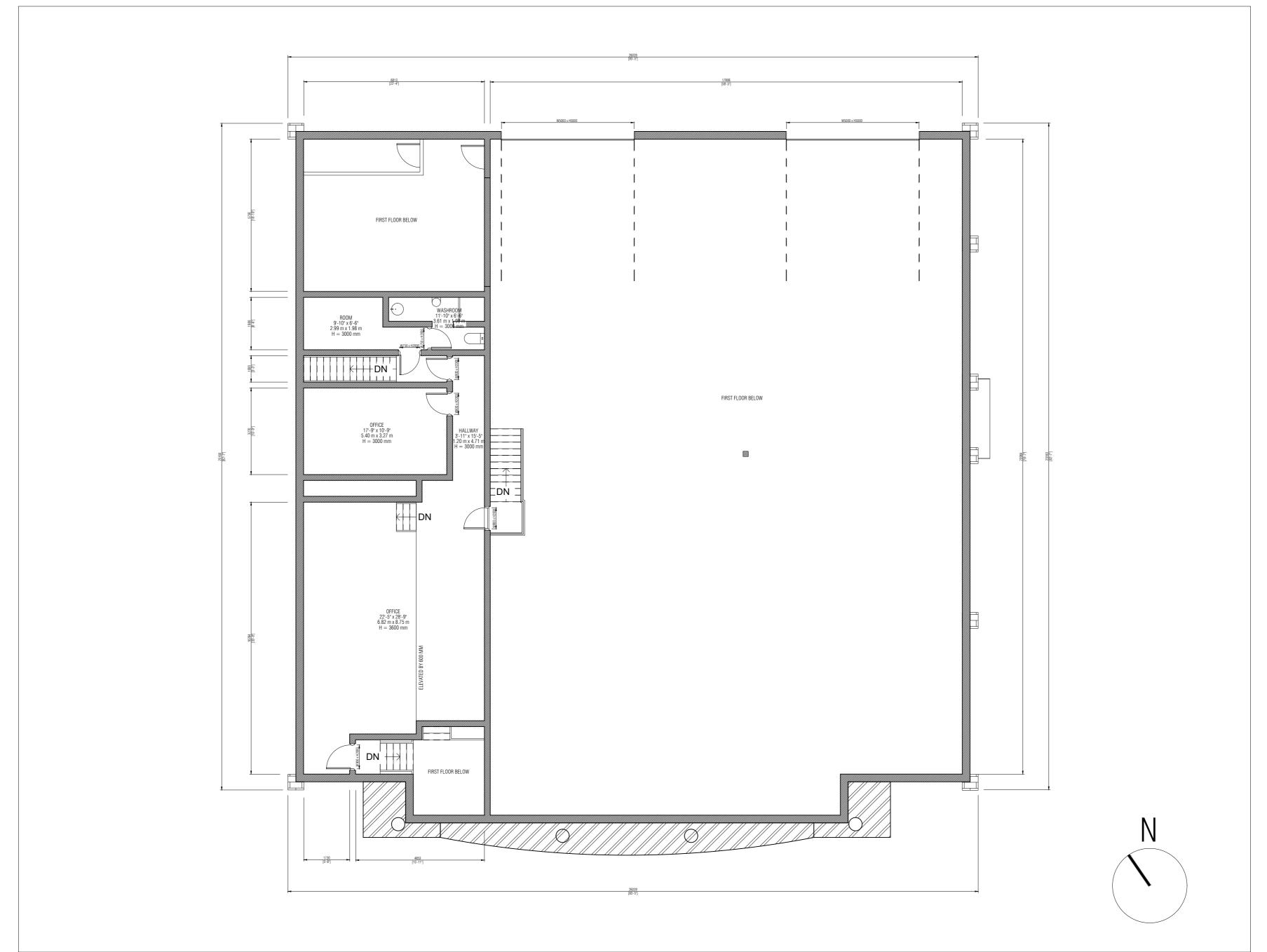
l D

12 - 18 - 2022

Sc

1:100

Sheet Number





6235 KENNEDY RD, MISSISSAUGA, ON

Address

6235 KENNEDY RD, MISSISSAUGA, ON

Note

This floor plan has been created from a Matterport MC250 Pro2 (accurate within +/- 2% within 15' from scan positions).

While every attempt has been made to ensure the accuracy of the floor plan, Sky Sight Aerial Solutions Inc. assumes no liability for any errors, omissions, or misstatements. This plan is for illustrative purposes and should only be used as such.

No.	Revision/Issue	Date

Project Name

6235 KENNEDY RD, MISSISSAUGA, ON

Project Type

SECOND FLOOR


D.

12 - 18 - 2022

Sc

1:100

Sheet Number





6235 KENNEDY RD, MISSISSAUGA, ON

Address

6235 KENNEDY RD, MISSISSAUGA, ON

Note

This elevation plan has been created from a Matterport MC250 Pro2 (accurate within +/- 2% within 15' from scan positions).

While every attempt has been made to ensure the accuracy of the elevation plan, Sky Sight Aerial Solutions Inc. assumes no liability for any errors, omissions, or misstatements. This plan is for illustrative purposes and should only be used as such.

No.	Revision/Issue	Date

Project Name

6235 KENNEDY RD, MISSISSAUGA, ON

Project Type

EAST ELEVATION


Date

12 - 18 - 2022

Scal

1:100

Sheet Number





6235 KENNEDY RD, MISSISSAUGA, ON

Address

6235 KENNEDY RD, MISSISSAUGA, ON

Note

This elevation plan has been created from a Matterport MC250 Pro2 (accurate within +/- 2% within 15' from scan positions).

While every attempt has been made to ensure the accuracy of the elevation plan, Sky Sight Aerial Solutions Inc. assumes no liability for any errors, omissions, or misstatements. This plan is for illustrative purposes and should only be used as such.

No.	Revision/Issue	Date

Project Name

6235 KENNEDY RD, MISSISSAUGA, ON

Project Type

SOUTH ELEVATION

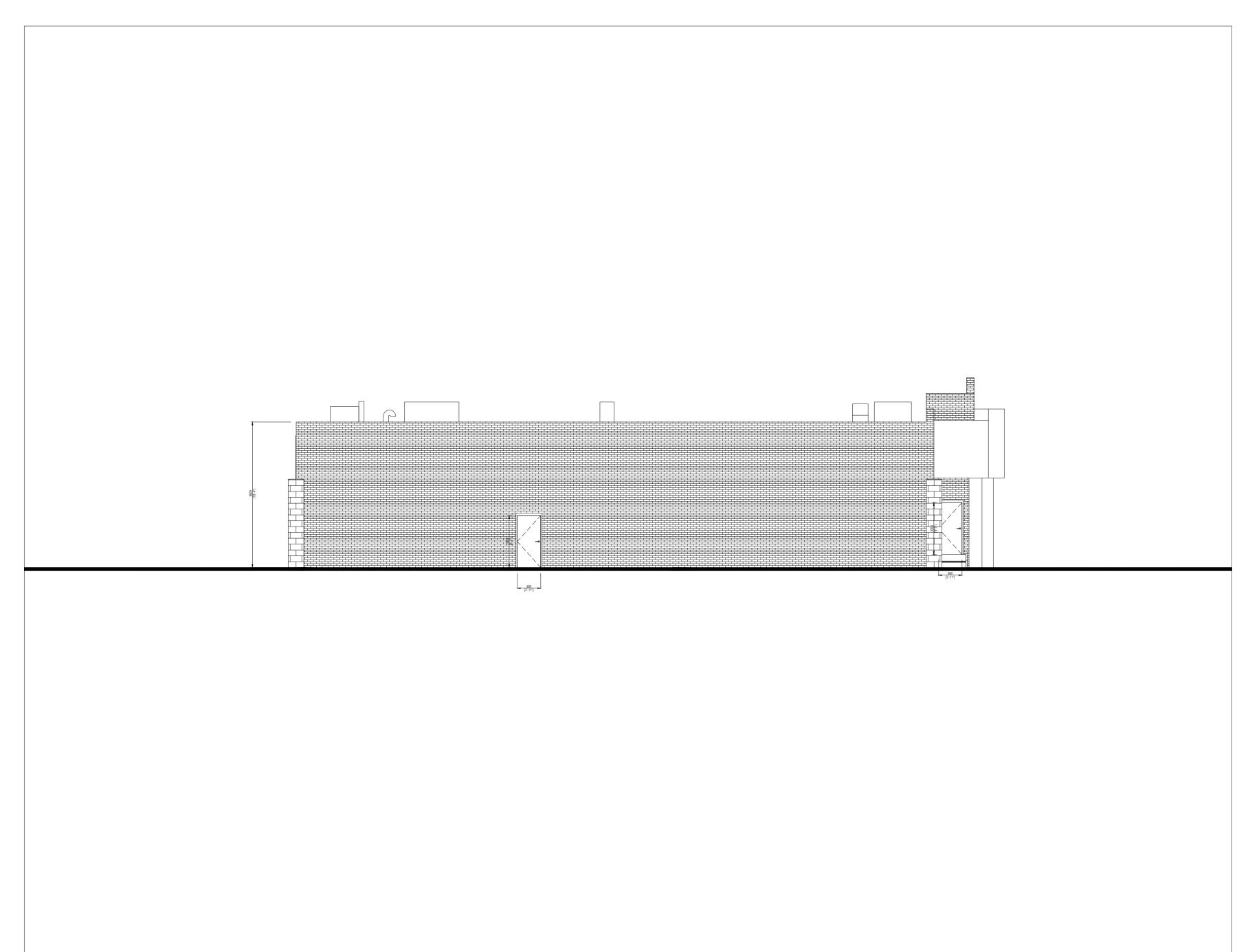
Date

12 - 18 - 2022

Scal

1:100

Sheet Number





6235 KENNEDY RD, MISSISSAUGA, ON

Address

6235 KENNEDY RD, MISSISSAUGA, ON

Note

This elevation plan has been created from a Matterport MC250 Pro2 (accurate within +/- 2% within 15' from scan positions).

While every attempt has been made to ensure the accuracy of the elevation plan, Sky Sight Aerial Solutions Inc. assumes no liability for any errors, omissions, or misstatements. This plan is for illustrative purposes and should only be used as such.

No.	Revision/Issue	Date

Project Name

6235 KENNEDY RD, MISSISSAUGA, ON

Project Type

WEST ELEVATION

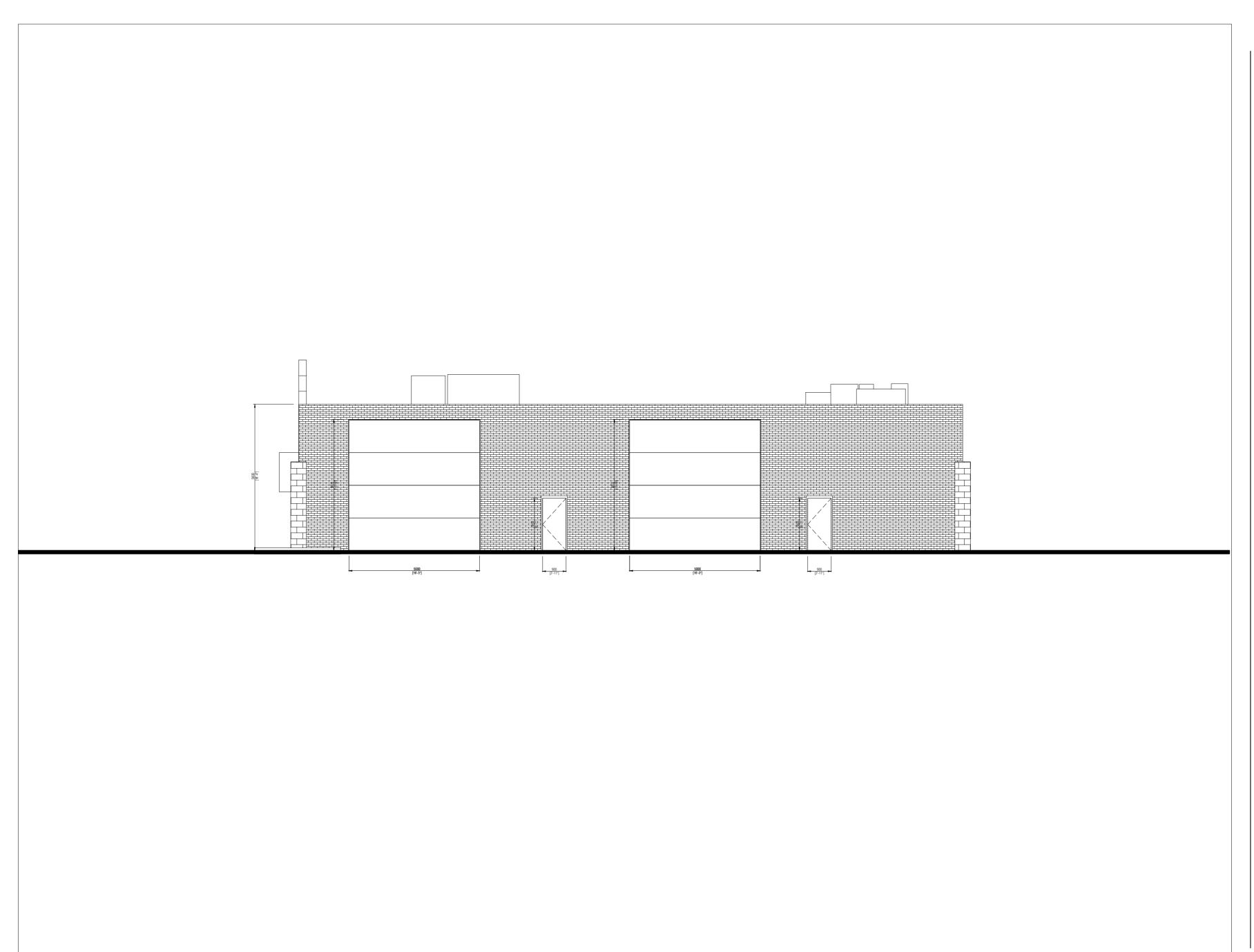
Date

12 - 18 - 2022

Sc

1:100

Sheet Number





6235 KENNEDY RD, MISSISSAUGA, ON

Address

6235 KENNEDY RD, MISSISSAUGA, ON

Note

This elevation plan has been created from a Matterport MC250 Pro2 (accurate within +/- 2% within 15' from scan positions).

While every attempt has been made to ensure the accuracy of the elevation plan, Sky Sight Aerial Solutions Inc. assumes no liability for any errors, omissions, or misstatements. This plan is for illustrative purposes and should only be used as such.

No.	Revision/Issue	Date

Project Name

6235 KENNEDY RD, MISSISSAUGA, ON

Project Type

NORTH ELEVATION

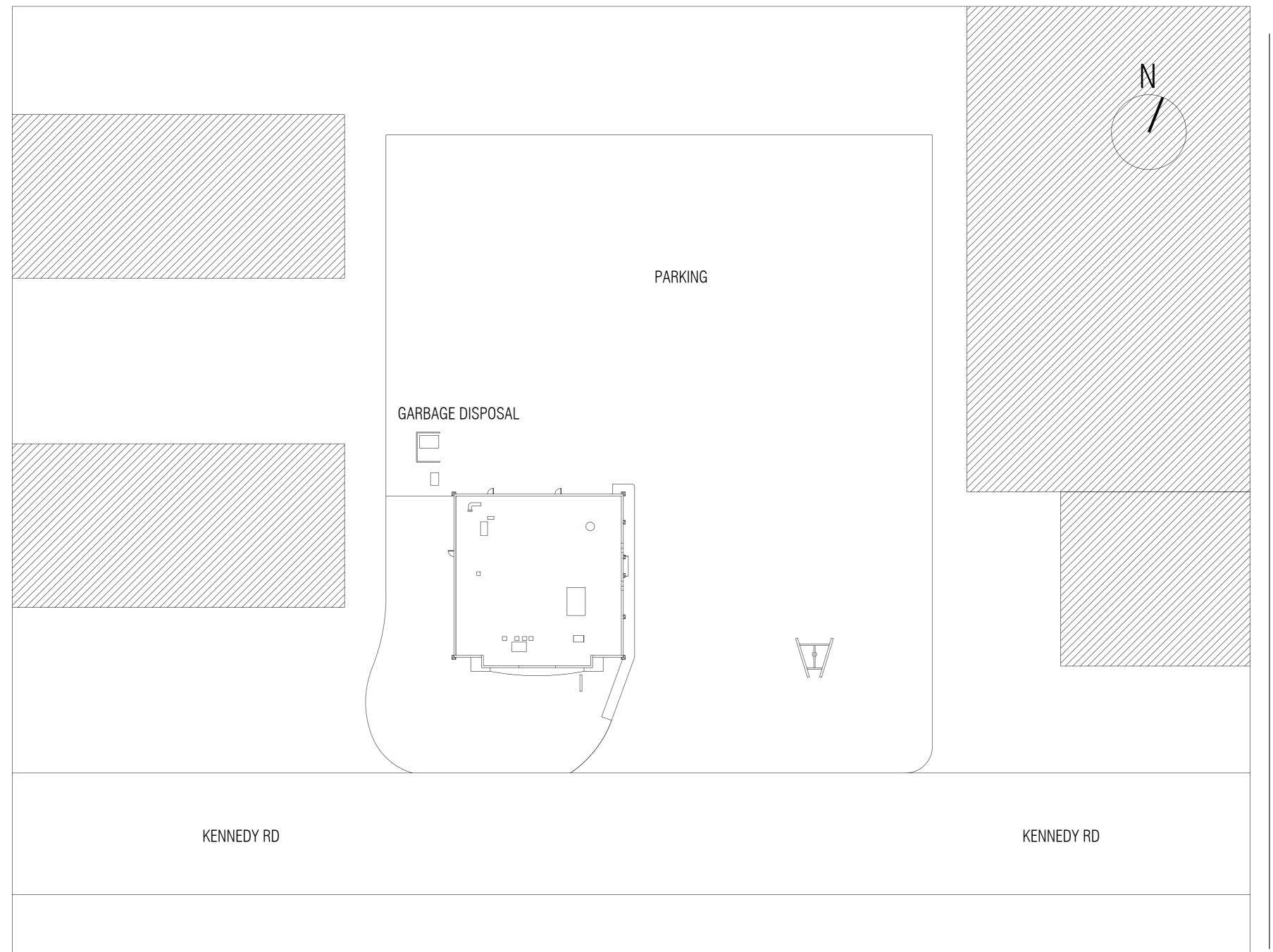
Date

12 - 18 - 2022

Scal

1:100

Sheet Number





6235 KENNEDY RD, MISSISSAUGA, ON

Address

6235 KENNEDY RD, MISSISSAUGA, ON

Notes

This site plan has been created from a Matterport MC250 Pro2 (accurate within +/- 2% within 15' from scan positions).

While every attempt has been made to ensure the accuracy of the site plan, Sky Sight Aerial Solutions Inc. assumes no liability for any errors, omissions, or misstatements. This plan is for illustrative purposes and should only be used as such.

No.	Revision/Issue	Date

Project Name

6235 KENNEDY RD, MISSISSAUGA, ON

Project Type

SITE PLAN

Date

12 - 18 - 2022

Sc

1:400

Sheet Number