
OFFERING MEMORANDUM

FLEX BUILDING - FOR SALE OR LEASE

100/0 CAP RATE

298 N Pine St, Globe, AZ 85501



6,160 SF | SINGLE STORY | BUILT 1980 | 0.15 ACRES

CONTACTS

AIDAN CLEGHORN

BellCornerstone 315.565.8302 acleghorn@bellcornerstone.com

BRIAN ROSSI

BellCornerstone 315.935.3162 brossi@bellcornerstone.com

OFFERING MEMORANDUM

298 N PINE ST

Globe, AZ 85501

DISCLAIMER

The information contained in the following Offering Memorandum has been prepared to provide a summary of unverified information to prospective buyers or tenants and to establish only a preliminary level of interest in the subject property. The information contained herein is not a substitute for a thorough due diligence investigation.

Prospect agrees that the proposed sale price and its terms, and any negotiations or discussions with respect to the transaction (collectively, "Confidential Information") are confidential. Prospect agrees that it shall, and that it shall cause Prospect's representatives to, maintain and protect the confidentiality of all Confidential Information. Further, Prospect agrees that it shall not, and that it shall cause its representatives to not, disclose any Confidential Information to anyone other than individuals working on Prospect's behalf directly or in connection with the proposed transaction who have agreed to be bound by the provisions of this paragraph.





Table of Contents

EXECUTIVE SUMMARY	4
MARKET OVERVIEW	5
DEMOGRAPHICS	6
LOCATION OVERVIEW	7
SITE OVERVIEW	8
PHOTOS	q

EXECUTIVE SUMMARY

298 N PINE ST Globe, AZ 85501

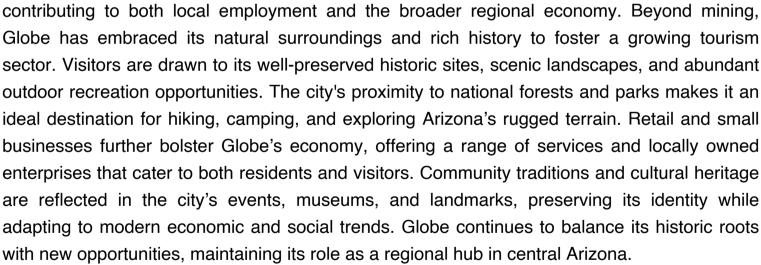
298 N Pine Street is a masonry 6,083 SF office/warehouse building originally constructed in 1967. The building has since been renovated several times, most recently in 2009. The property is currently 100% occupied by one tenant, the newspaper Arizona Silver Belt and its sister title The Copper Country News. The existing lease can be assigned to the new owner or the property can be delivered vacant. Newspaper is no longer printing at this location and could downsize and stay in 1,000 SF, or leave the building entirely. The building is situated on a 0.15-acre site. Globe, AZ is located 60 miles east of Phoenix on Route 60 and 100 miles north of Tucson.





Globe, AZ

Globe, situated in Gila County, is a historic city with a dynamic economy rooted in mining, tourism, and local commerce. Originally established as a copper mining hub, Globe's heritage is deeply intertwined with the industry that shaped its development, and mining remains a key economic driver today. The city continues to support active mineral extraction operations, contributing to both local employment and the broader regional economy. B Globe has embraced its natural surroundings and rich history to foster a granter. Visite received to the property of the property









POPULATION

City: Globe 7,179

State: Arizona 7.53 M

MEDIAN AGE

City: Globe, AZ **45.2 Years**

State: Arizona 38.8 Years

	2024 STATISTICS		
	2 Mile	5 Mile	10 Mile
Population 2024 Total Households Avg Household Size Avg Household Income	8,038 3,210 2.3 \$66,082	14,797 5,741 2.4 \$67,050	15,765 6,136 2.4 \$67,645

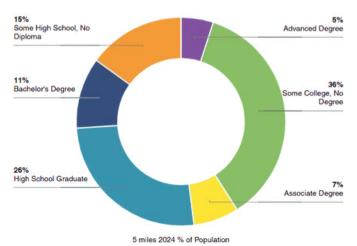
MEDIAN HOUSEHOLD INCOME

City: Globe, AZ \$77,540

State: Arizona \$76,872

EDUCATIONAL ATTAINMENT

Highest level of education among people aged 25 years and older as 80% more or less than Arizona at large.

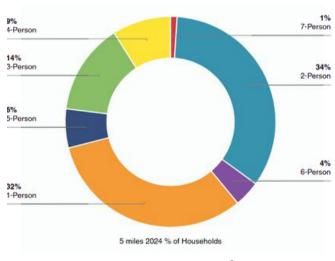


ECONOMIC INDICATORS

3.7% Unemployment Rate

4.0% **Unemployment Rate**

HOUSEHOLDS

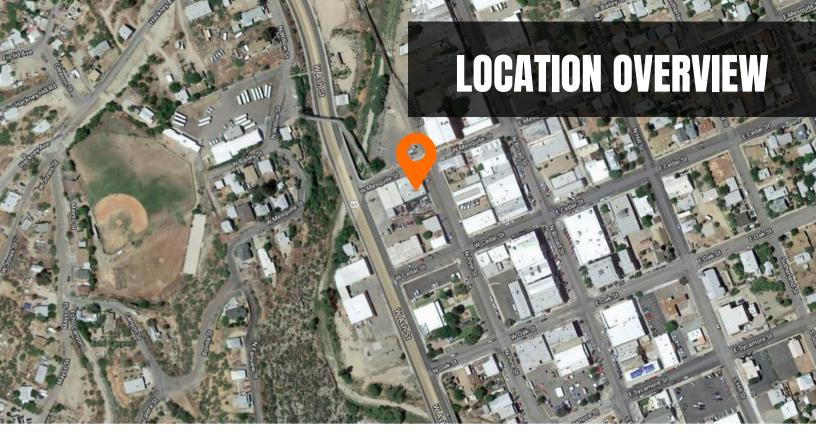


City: Globe, AZ

State: Arizona 2.797 M



Average Household Size





HIGHWAY ACCESS

U.S. Highway 60 An eastwest highway connecting Globe to Phoenix to the west and Show Low to the northeast.

U.S. Route 70 An east-west route that begins in Globe and extends southeastward, providing access to Safford and further into New Mexico.

Interstate 77 A north-south highway connecting Globe to Tucson to the south and Holbrook to the north.



AIRPORT PROXIMITY

Globe Municipal Airport (P13): Located approximately 4 miles (6.4 kilometers) south of Globe's central business district, this public-use airport caters primarily to general aviation.

Phoenix-Mesa Gateway Airport (AZA):

Situated about 75 miles (121 kilometers) west of Globe, offering commercial flight services.

Phoenix Sky Harbor International Airport (PHX): Located roughly 87 miles (140 kilometers) west of Globe, this is the nearest major airport offering a wide range of domestic and international flights.

SITE OVERVIEW

SITE

Property Type:	Flex
Building Class:	Class C
Zoning:	C-3
Year Built:	1980
Building SF:	6,160 SF Total
	Office: 2,300 SF
	Warehouse: 3,860 SF
Acres:	0.15 AC
Floors:	1
Parking:	Street Parking
Exterior Docks:	1 Dock Door

TENANT INFORMATION

- Arizona Silver Belt
- · Currently leasing entire building through 2032
- · No longer printing at this location
- Back half of the building is available
- 10% CAP rate

ZONING: C-3

CENTRAL COMMERCIAL DISTRICT

The Central Commercial (C-3) District is intended to provide for the full range o fsales, services, and office uses necessary to maintain a vital downtown area and permits those uses which are oriented toward serving the entire community. The district is intended to preserve, protect, and enhance the central business district of the City. Permitted uses include most commercial uses, including most retail and office uses. The subject's publishing use is a permitted property type.


















BELLCORNERSTONE Commercial Real Estate



www.BellCornerstone.com